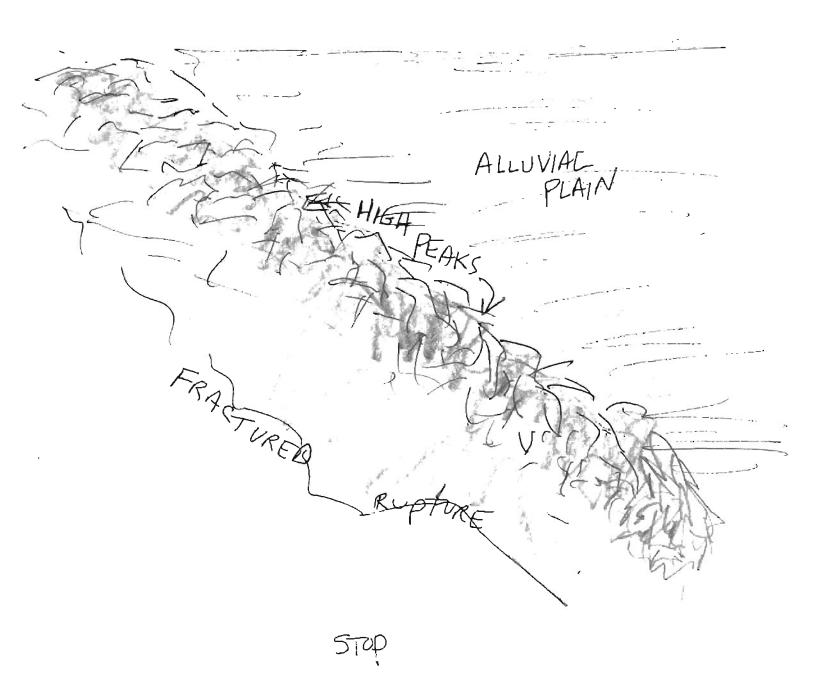
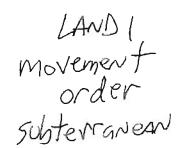
BLACKBOARD

LAND /

FROM High ALTItude



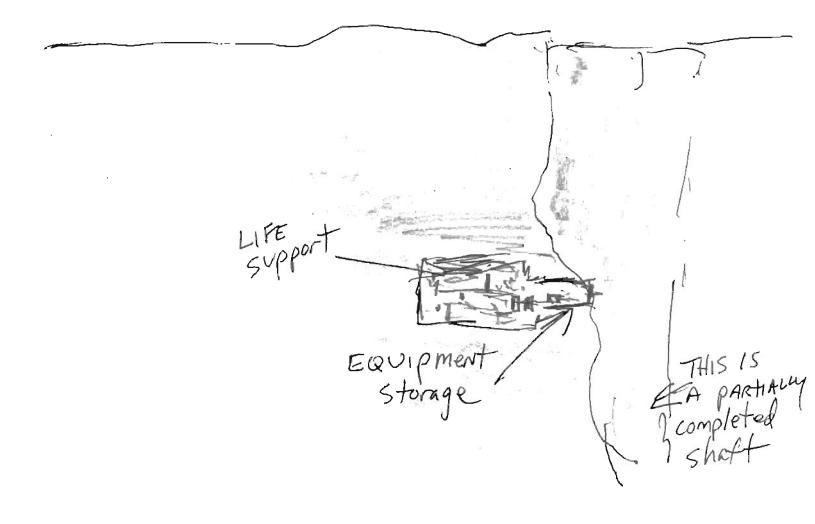
RL ACKBOARD



HEAT AS TUNNELING! THIS WA! Done WIgreat her BORING that littlerally ROCK HEATED/ MELTED melts & fuses Hwas used to make Then Fused TURNEL 1 FACILITY, NOT completed project is But isense either Not completed project is or I am seeing it at a time when the Rock or Jam seeing it at a time the Rock on going AND sus pended - maybe Needs to incure i or stabilize Needs to incure i or stabilize tunnel (facility

LAND 1 BLACKBUARD I sense a this has Remote BEEN mapped to the High Rugged TINKEST detail 34 BASALT WINDSWEPT 1 STILL suphisticated ROCK "laser imaging/ mapping TREME.J KOLCANIC GEOLOGICALLY ACTIVE substrata inection and LAND 1 rocksmoothed movement rike ke subterranean cream BLACKBOAND A DRILL BITTER USING FUSION or some great heat that can industrial sands whining humming melt then reform rock BURITTOCK High technology UNFINIShed

SUB TEARANEAN FACILITY



Underground FACILITY The "ROOF" IS A NANO Technology coating that generates AN image A "Screen" that CAN Appear as sky with clouds, weather survise-sunset, stars etc. Looking up-it seems Like Natural environment with Normal day/Night/vieather cycles-But it is ALL projected via THIS LOOKS LIKE SK 17. CARY T TRANSport systems To get from place to WASte 15 recycled - what THIS IS AN underground city can' be reused other material is firsed into rock Stat

I SAW A Deep chasm LIKE the GRAND CANYON (Not AS BIG) very steep, deep, rocky I saw misty clouds that could be steam - A sense of valcanism. TWO LIFEFORMS CLIMBED down at the Lip - High on the edge - heading down A SENSE of LOND of the Rings type adventure et ploration.